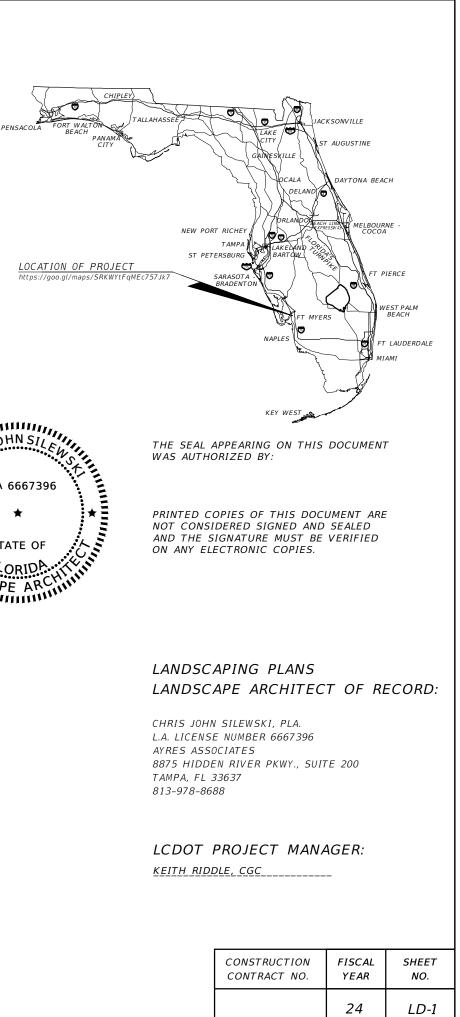
LEE COUNTY DEPARTMENT OF TRANSPORTATION

CONTRACT PLANS

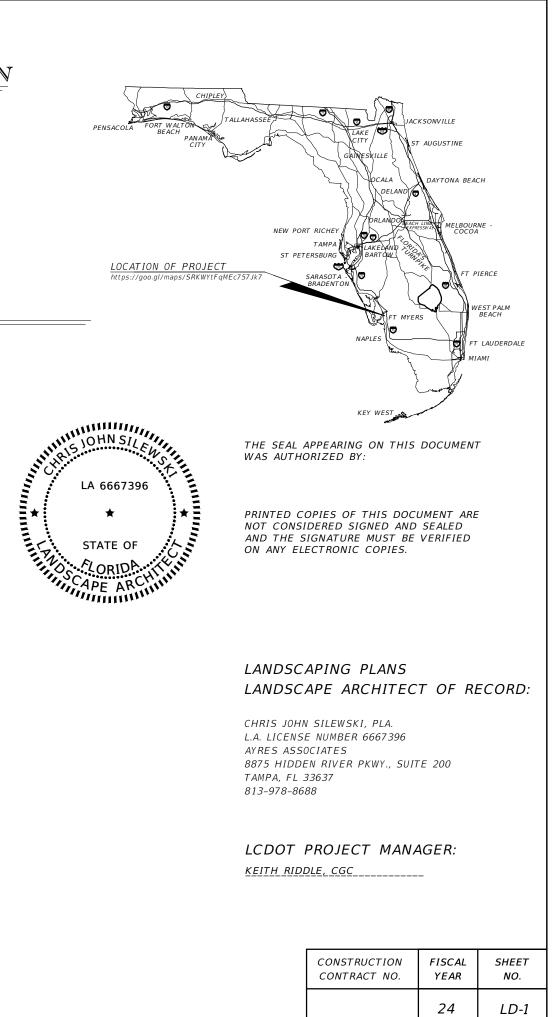


FINANCIAL PROJECT ID 442123-1-58-01

(FEDERAL FUNDS)

BUCKINGHAM RD AND GUNNERY RD ROUNDABOUT - LAP

LANDSCAPE PLANS



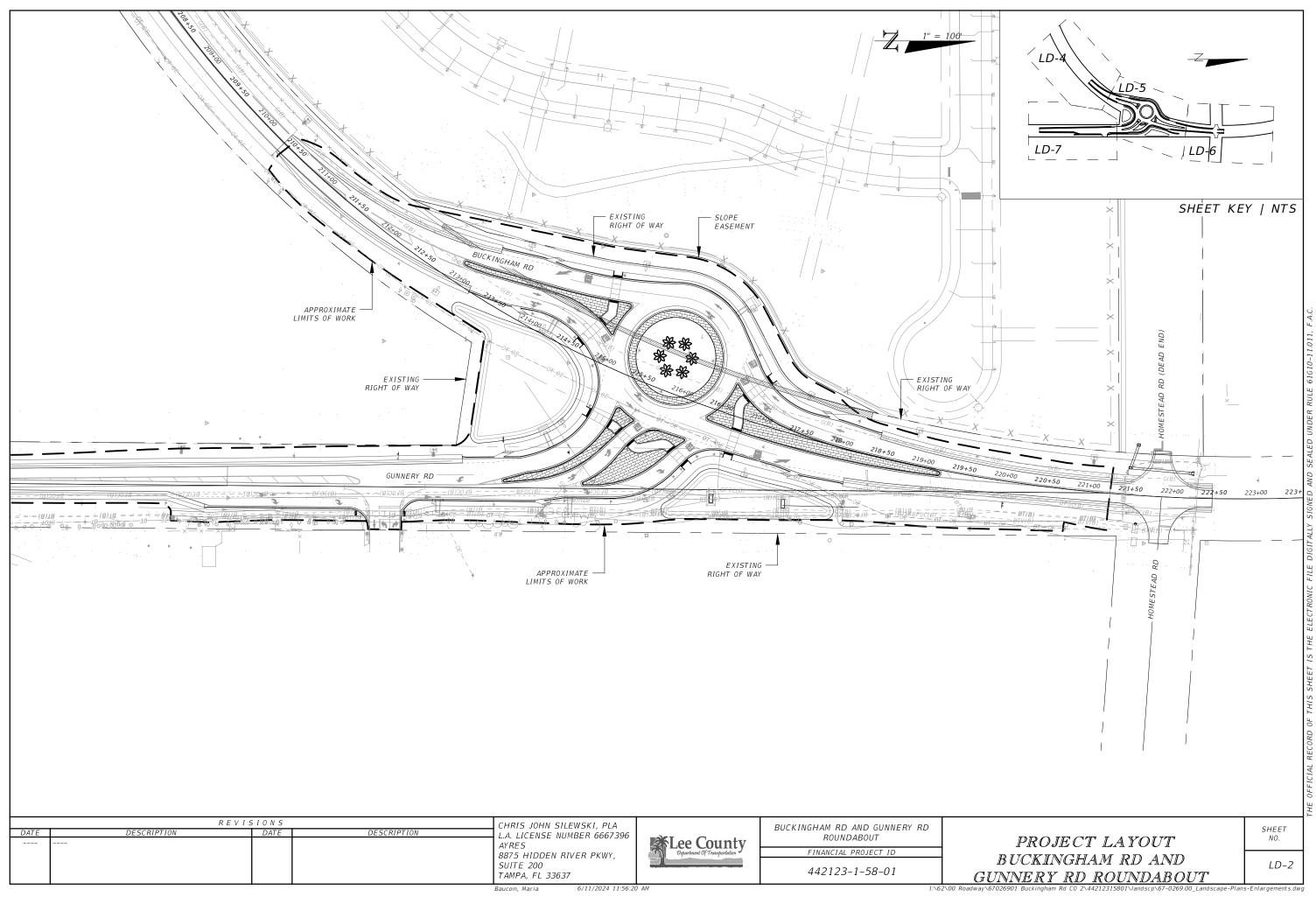
BaucomM	

6/3/2024 12:58:37 PM

INDEX OF LANDSCAPING PLANS SHEET NO. SHEET DESCRIPTION LD-1 KEY SHEET LD-2 PROJECT LAYOUT LD-3 GENERAL NOTES & MAINTENANCE NOTES LANDSCAPE PLAN (1) LD-4 LD-5 LANDSCAPE PLAN (2) LD-6 LANDSCAPE PLAN (3)

- LD-7 LANDSCAPE PLAN (4)
- LD-8 LANDSCAPE DETAILS (1)
- LD-9 LANDSCAPE DETAILS (2)
- LD-10 TABULATION OF QUANTITIES AND PLANT SCHEDULE

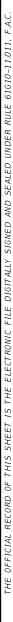
I:\62\00 Roadway\67026901 Buckingham Rd CO 2\44212315801\landscp\67-0269.00 Sheet.dw L-Key

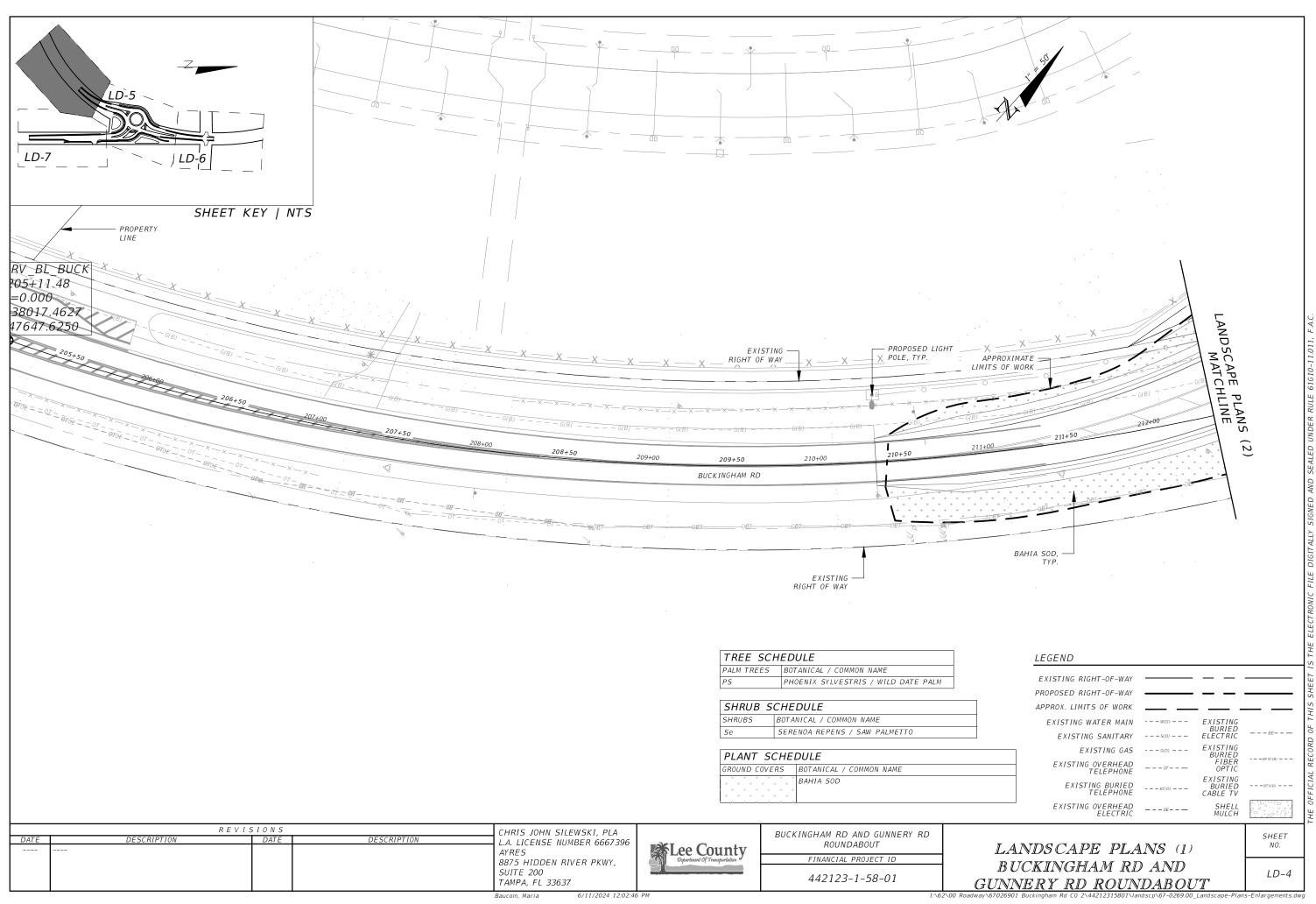


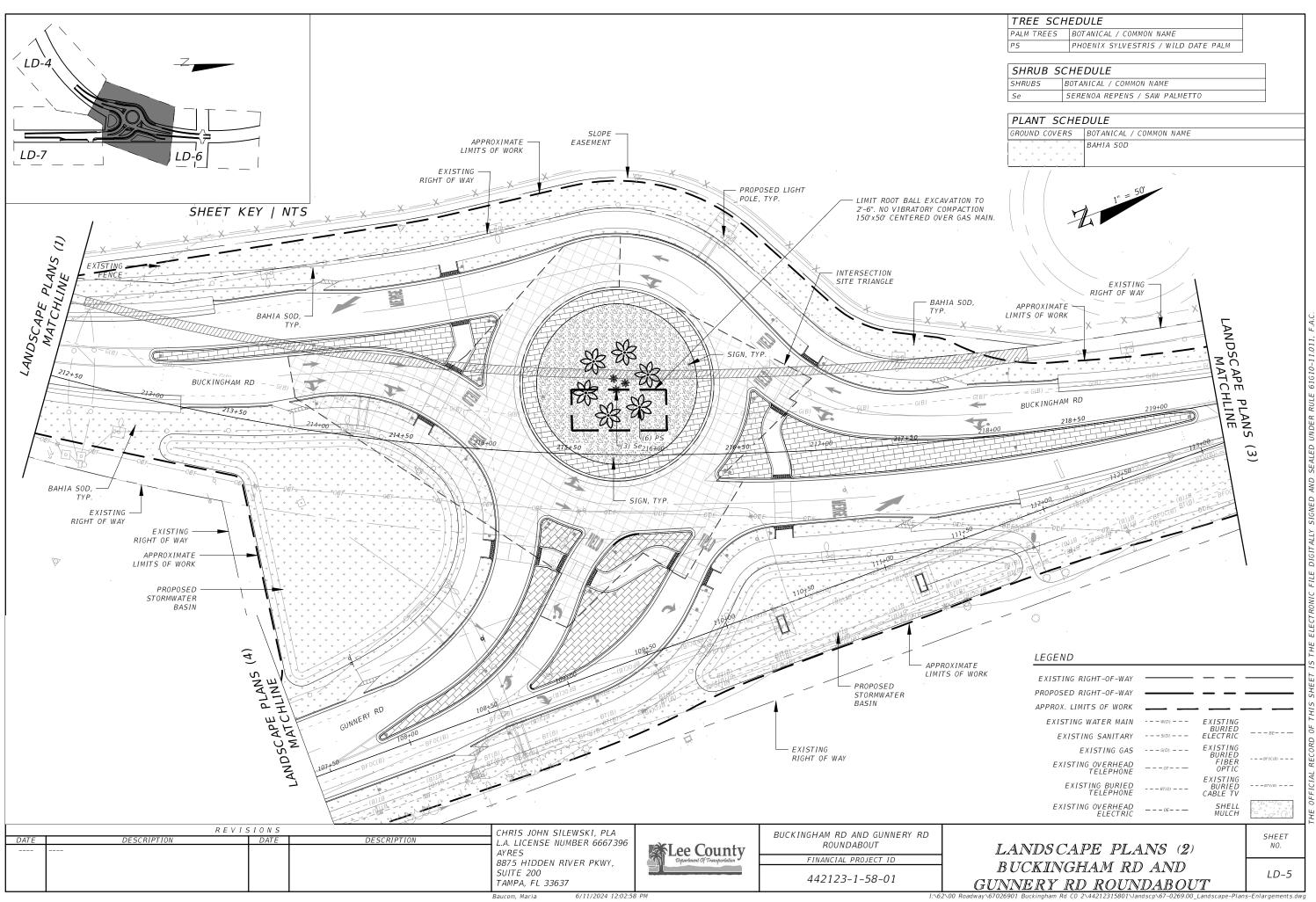
GENERAL LANDSCAPE NOTES

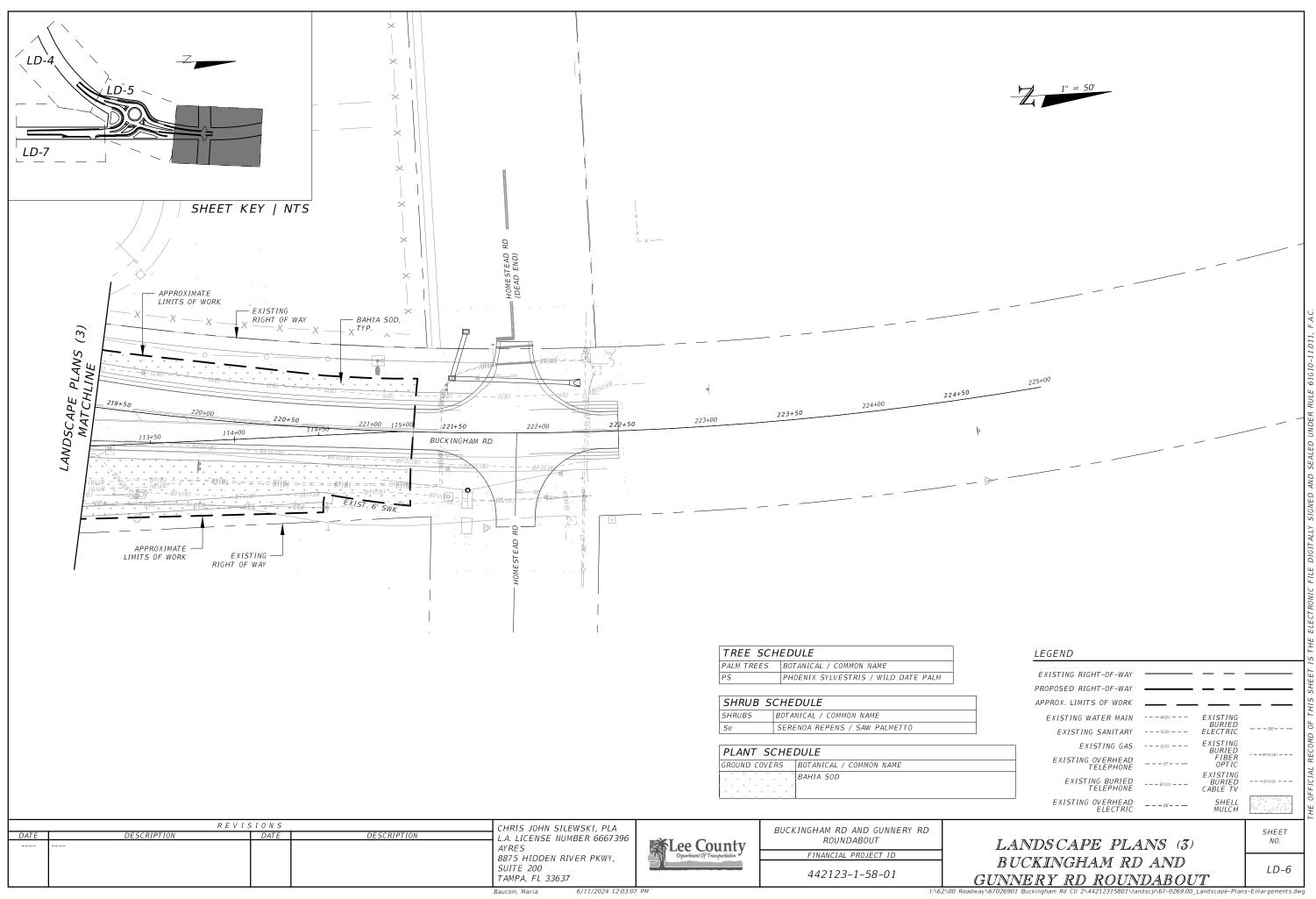
- 1. Roadway design speed planting limits are based on existing project design speed and required setbacks as found in FDOT Design Manual and FDOT Standard Plans:
- 2. Criteria based on the FDOT 2024-2025 design manual and the 2011 AASHTO "Green Book".
- 3. No vegetation shall be placed in a manner where by official departmental traffic control signing would be discerned as being screened.
- 4. Prior to submission of bid, the contractor shall visit the site and fully inform themselves of the conditions, under which the work is to be accomplished.
- 5. The contractor to verify all utility locations, paving, and elevations, prior to start of work. Notify Lee County, in writing, of unsatisfactory conditions prior to start of work. Start of work will indicate acceptance of conditions and full responsibility for completing work.
- 6. Verify underground and above ground utility locations prior to any excavation. If underground utilities or obstructions maybe and/or are encountered during excavation of planting areas or pits, immediately inform Lee County. Alternate locations will be selected by Lee County. Such changes in location should be made by the contractor without additional compensation.
- 7. The contractor will bear sole responsibility for any and all damages that results from activities or work due to improper verification of utilities and/or operator error
- 8. No plant material substitution should be made on this project without explicit written approval from LCDOT.
- 9. Installation of palms and plants must not screen the vision of drivers and pedestrians, see FDOT FY2024-25 Standard Plans and Current Design Manual for Clear Site Limits or site visibility triangles at intersections. Coordinate so as not to obstruct the visibility of directional, informational, or traffic control signs as well as traffic signals. Field adjust Palms and Palm locations with Lee County construction representative as required to avoid conflict with light poles, sign supports, utility poles, walls and fences, etc.
- 10. Lee County construction representatives reserve the right to make minor adjustments, in the field, to the locations of palms and shrubs in ground covers. All areas with in the drip line of a protected tree should maintain their original grade and soil compaction.
- 11. The contractor shall be responsible for providing proper drainage for all palms and plant materials. Palms set too high or too low may be rejected. Verify proposed finish grades with Lee County and set palms accordingly.
- 12. The contractor shall be responsible for properly securing all palms and large shrubs immediately after planting. All guy wires shall be flagged, and all stakes shall be driven flush with surrounding grade for Public Safety.
- 13. Landscape contractor shall be responsible for maintaining and watering required for the establishment and proper maintenance of plant materials from the date of installation to the date of final warranty.
- 14. Bed lines shall have well-defined trench edges to contain mulch. Bed lines shall be laid out with string line for straight lines, curved bed edges are to be smooth and continues per plan layout. Palms or shrubs shown in a line on the plans shall have the trunks/canopies in proper alignment upon visual inspection after installation.
- 15. At the time of substantial approval the contractor shall provide Lee County, with a maintenance manual containing instructions for the proper care of all material specified to the job. and any pertinent manufactures literature to Lee County.
- 16. All landscape materials must be installed and maintained in accordance with FDOT Standard Plans, FDOT Design Manual and all other applicable FY2024-25 department standards, plans and regulations.
- 17. Application of herbicides shall be performed by a person possessing a current Florida Restricted Use Pesticide License in the Core Curriculum, right of way and aquatic categories.

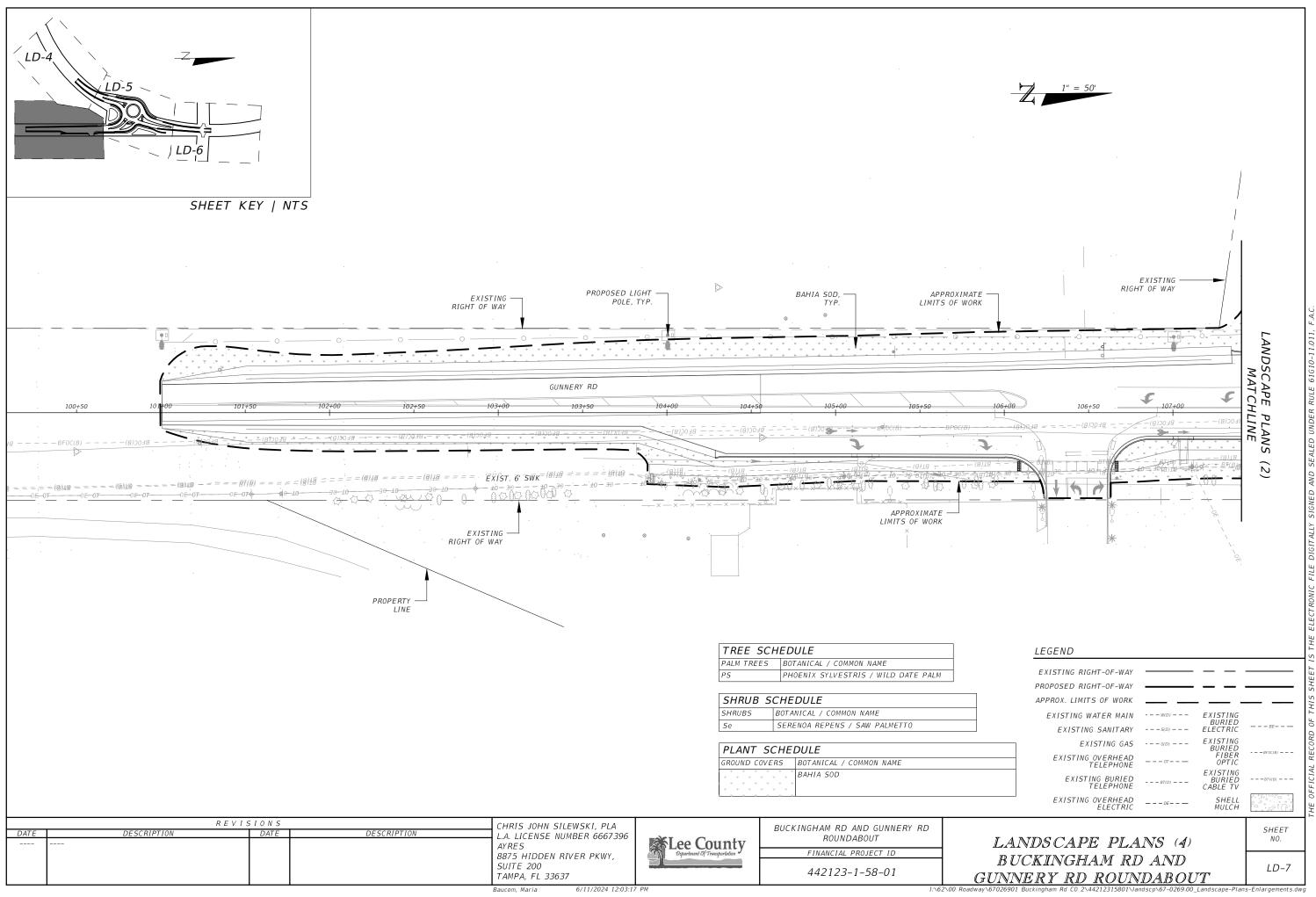
DATE	REV DESCRIPTION	ISIONS DATE	DESCRIPTION	CHRIS JOHN SILEWSKI, PLA L.A. LICENSE NUMBER 6667396		BUCKINGHAM RD AND GUNNERY RD ROUNDABOUT	GENERAL NOTES &	SHEET
				AYRES	Lee County	FINANCIAL PROJECT ID	MAINTENANCE NOTES	NO.
				8875 HIDDEN RIVER PKWY, SUITE 200			BUCKINGHAM RD AND	LD-3
				TAMPA, FL 33637		442123-1-58-01	GUNNERY RD ROUNDABOUT	
				Baucom, Maria 6/11/2024 11:53:5	9 AM		I:\62\00 Roadway\67026901 Buckingham Rd C0 2\44212315801\landscp\67-0269.00	0_L-Note_Sheets.dwg

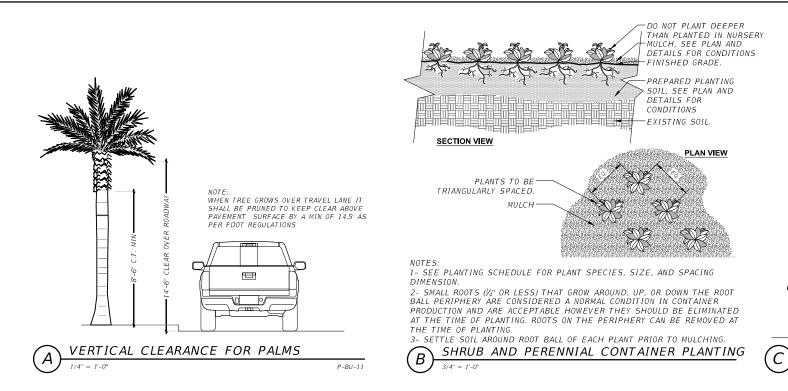




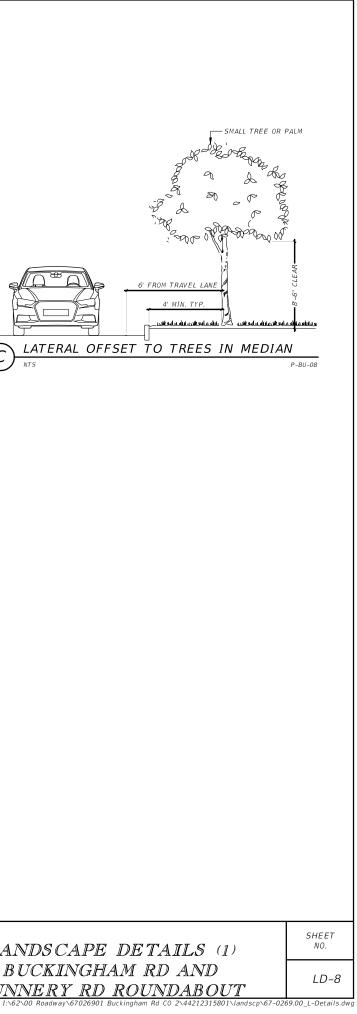









DATE	R E V I S DESCRIPTION	SIONS DATE	DESCRIPTION	CHRIS JOHN SILEWSKI, PLA L.A. LICENSE NUMBER 6667396		BUCKINGHAM RD AND GUNNERY RD	
				AYRES 8875 HIDDEN RIVER PKWY,	Lee County Department Of Transportation	ROUNDABOUT FINANCIAL PROJECT ID	LAN
				SUITE 200 TAMPA, FL 33637		442123-1-58-01	BU GUNI



- Details not intended to apply when bracing is intended to address safety considerations. When bracing for safety, refer to Designer generated signed and sealed details. These guidelines are not intended to apply when the tree or palm is within falling distance of a roadway, pedestrian or bicycle route, under extreme wind loads, non-standard soil properties, non-standard plant dimensions, or when rootball is anticipated to be greater than 4 feet diameter and planted on 1:3 slope or steeper.
- Slopes shown are Vertical:Horizontal.
- grown in containers.
- settling and set plumb to the horizon.


- ground cover. Never pile mulch against the tree trunk.
- detailed on the Index.
- in the tree bark.



Baucom,	Maria	6/11/2024	11:58:5

			G	ENERAL BID ITE	MS						
PAY ITEM NC).	Description			NOTES				U	JNIT	т
0580 12 10	She	ll Mulch (3" Depth)	SEE PLANS, DETAILS AND	SPECIFICATIONS						СҮ	
PAY ITEM NO.	SYM.	BOTANICAL NAME	COMMON NAME	TABULATIC	ON OF QUANTIT MAX. MAINTAINED	ES FOR PLA	NT MATERIAL REMARKS	UNIT	TOTAL		D-4
00 / 0					SIZE					PLAN	FINAL
0570 1 2	PLAN		BAHIA SOD	SOD	N/A	SOD	SOD	SY	SEE ROADWAY		-
0580 1 1	Se PS	SERENOA REPENS	SAW PALMETTO	36" HT MIN. 12'-16' HT.	N/A N/A	5' O.C. SEE PLAN	15 GAL. 16" CAL. MIN., FG, Maintain to single trunk	EA	6	5 -	-

DATE	R E V I S DESCRIPTION	SIONS DATE	DESCRIPTION	CHRIS JOHN SILEWSKI, PLA L.A. LICENSE NUMBER 6667396		BUCKINGHAM RD AND GUNNERY RD ROUNDABOUT	TABU
				AYRES 8875 HIDDEN RIVER PKWY,	Department Of Transportation	FINANCIAL PROJECT ID	
				SUITE 200 TAMPA, FL 33637		442123-1-58-01	B GUN



-				5		
-4		D-5	-	.D-6		.D-7
FINAL	PLAN	FINAL	PLAN	FINAL	PLAN	FINAL
-	-	-	-	-	-	-
-	6	5 -	-	-	-	-
•	6	5 -	-	-	-	-
	LATIO D PLA				ES	SHEE NO.
AN	LATIO D PLA CKINO	NT S	CHED	ULE	ËS	

A.C. 516 IS SHE OF AL ОF HΕ